REPORT ON

GEOTECHNICAL INVESTIGATIONS

FOR THE PROPOSED

Islamia High School-cum-Inter College At Olhanpur, Block - Marhaura, Dist. Saran

Your Letter No.- BSEIDC/TECH/1960/2018-1369 Dated - 02.03.2021 [SI. No. 21]

Submitted to The Chief Engineer **BSEIDC**, Patna

March, 2021



BIHAR FOUNDATION CONSULTANTS

[A unit of Baidyanath Foundation Consultants Pvt. Ltd.] Ganga Darshan Apartment, Flat No. 403.

Patna - 10

[e-mail : bifcon.pat@gmail.com, Phone No: + 91612 - 2272826]



Bihar Foundation Consultants 403, Ganga Darshan Apartment, Patna-10 [A Unit : Baidyanath Foundation Consultants Pvt. Ltd.]

PN - 210324

CONTENTS

<u>SI.No.</u>	Description	Page No.
1	Introduction	1
2	Field Work	1
3	Laboratory Test	2
4	Presentation of Test Results	2
5	Soil Stratification	2
6	Foundation Analysis	2
7	Recommendations	3

Appendix

[Containing Figures and Tables]

- A. Bore Holes Location Map
- B. Field Test Observations & Laboratory Test Results
- C. Graph of Grain size Analysis
- D. Triaxial shear / Direct shear strength test curves
- E. `e-log p' Curves from Consolidation Tests [Not required]
- F. Sample calculation of pile
- G. Copy of Work Oder

Report on Sub Soil Investigation for the proposed Islamia High School-cum-Inter College at Olhanpur, Block - Marhaura, Dist. Saran

1. INTRODUCTION

The subsoil investigations reported herein were taken up (vide W.O. No. BSEIDC/Tech/1960/2018-1369 Dated – 02.03.2021

[Serial No. 21]

to find out the nature of subsoil at the site of the proposed construction

and to recommend the capacity and type of its foundation. After certain tests on the soil, as detailed below, the desired recommendations have been made on **page 3** of this Report.

2. FIELD WORK

The fieldwork consisted of sinking a bore hole, conducting the necessary field tests in it and collecting soil samples from it for conducting laboratory tests on them.

2.1. Boring

Taking guidance from IS: 1892, one bore hole of 150 mm diameter was sunk at the location shown in the bore hole location map.

2.2 Sampling

2.2.1 Undisturbed Soil Samples

Open drive samplers of 100-mm diameter and about 450-mm length were used for obtaining undisturbed samples of cohesive soils. The collection, sealing, labeling and transportation of the samples to the laboratory were done as per the IS guide-lines.

2.2.2 Disturbed Soil Samples

Disturbed soil samples were collected from the bore hole at suitable intervals of depth (not more than 2.5 m) and at all depths of change in the nature of the subsoil. These samples were sealed in polythene bags with proper identification labels.

2.3 Field Tests

2.3.1 Standard Penetration Tests (SPT)

These tests were conducted as per IS: 2131 – 1963. The depth interval between two consecutive tests was 1 to 1.5 m. The tests were located in between the levels at which undisturbed soil samples were collected.

Report on Sub Soil Investigation for the proposed Islamia High School-cum-Inter College at Olhanpur, Block - Marhaura, Dist. Saran

3. LABORATORY TESTS

Some or all of the following laboratory tests, as necessary, were done on the collected soil samples. Representative soil samples were selected for this from the different soil strata encountered during boring. The tests were performed as per the relevant Indian Standard Codes of Practice.

- (a) Natural moisture content
- (b) Bulk density
- (c) Grain size analysis (using sieves and / or hydrometer)
- (d) Specific gravity of soil solids
- (e) Atterberg's limit tests (liquid, plastic and shrinkage limits)
- (f) Shear Tests :
 - [I] Triaxial compression test (unconsolidated undrained), generally for fine- grained soils
 - [II] Unconfined compression tests, only on cohesive soils
 - [III] Direct shear tests, generally for coarse-grained soils
- (g) Chemical tests on soil/ground water
- (h) Other tests as and when required.

4. PRESENTATION OF TEST RESULTS

The field and laboratory test results are given in the Appendix - B.

5. SOIL STRATIFICATION

The results of field tests in three bore holes sunk at the site [vide Location Sketch in App. A] and the results of laboratory tests conducted on the collected soil samples indicate that the soil stratification at the site is as describe below.

The subsoil in all BH's is sandy clayey silt / clayey silt [type ML/MI] in various sequences and different depths up to the investigated depth of 10.5 m bgl. But in BH 3, from about 7.5 m to 10.5 m depth bgl, it is silty clay [type CI].

Ground water table was struck at about 3.20 m to 3.30 m depth below GL in March, 2021. It is subject to seasonal variations.

6. FOUNDATION ANALYSIS

The safe capacity of foundation of any type and size may be determined on the basis of the soil data given in this Report by using the standard methods of foundation design and following the relevant Indian Standard Codes. Report on Sub Soil Investigation for the proposed Islamia High School-cum-Inter College at Olhanpur, Block - Marhaura, Dist. Saran

7. RECOMMENDATIONS

The design of the foundation for the proposed structure depends on the nature of both [a] the subsoil and [b] the structure.

The subsoil in all BH's is sandy clayey silt / clayey silt [type ML/MI] in various sequences and different depths up to the investigated depth of 10.5 m bgl. But in BH 3, from about 7.5 m to 10.5 m depth bgl, it is silty clay [type CI].

Ground water table was struck at about 3.20 m to 3.30 m depth below GL in March, 2021. It is subject to seasonal variations.

In the present case,

- 1. The proposed structure may be provided with shallow foundation at a depth of 1.5 m or more.
- 2. The subsoil is mostly silt. Hence placement of bored cast in situ plane or u/r piles may not be desirable as this formation will collapse during such pile placement. Driven piles will be uneconomical.

The values of net allowable bearing pressures of foundations of certain sizes and depths have been calculated [vide sample of Calculation in Appendix - F] and are tabulated below.

Depth (m)	Width (m)	Net all	owable bearing pres	ssure (t/m²)	Maximum expected
below GL	Width (m)	Strip footing	Square footing	Raft foundation	settlement (mm)
	2.0	6.0	6.6		50
1.5	3.0	6.2	6.4		50
	10.0	A		8.0	75
	2.0	7.3	8.2		50
2.0	3.0	7.4	7.9		50
	10.0			9.3	75
	2.0	8.8	9.9		50
2.5	3.0	8.7	9.5		50
	10.0			10.4	75
	2.0	10.4	11.6		50
3.0	3.0	10.1	11.2		50
	10.0	/		10.9	75
	2.0	11.8	12.7		50
3.5	3.0	11.3	11.6		50
	10.0	·		11.3	75
	2.0	12.7	12.7		50
4.0	3.0	11.6	11.6		50
	10.0			11.7	75
	2.0	13.9	13.9		50
4.5	3.0	12.7	12.7		50
	10.0			12.1	75

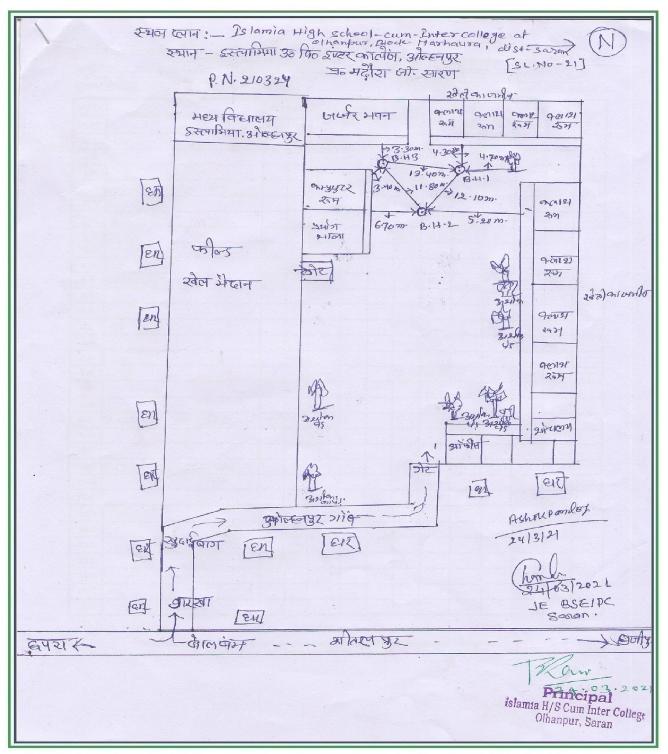
Table 1: Allowable Net Bearing Pressures $[q_{na}]$ and Settlements Expected [s]

Note:

If a soil condition much different from those reported herein is met with during foundation trenching, suitable steps should be taken.

For Bihar Foundation Consultants,

(Prof. C.N. Sinha, Dr.-Ing., FIE) Chief Consultant.



Bihar Foundation Consultants 403, Ganga Darshan Apartment, Patna-10 [A Unit : Baidyanath Foundation Consultants Pvt. Ltd.]

PN -210324

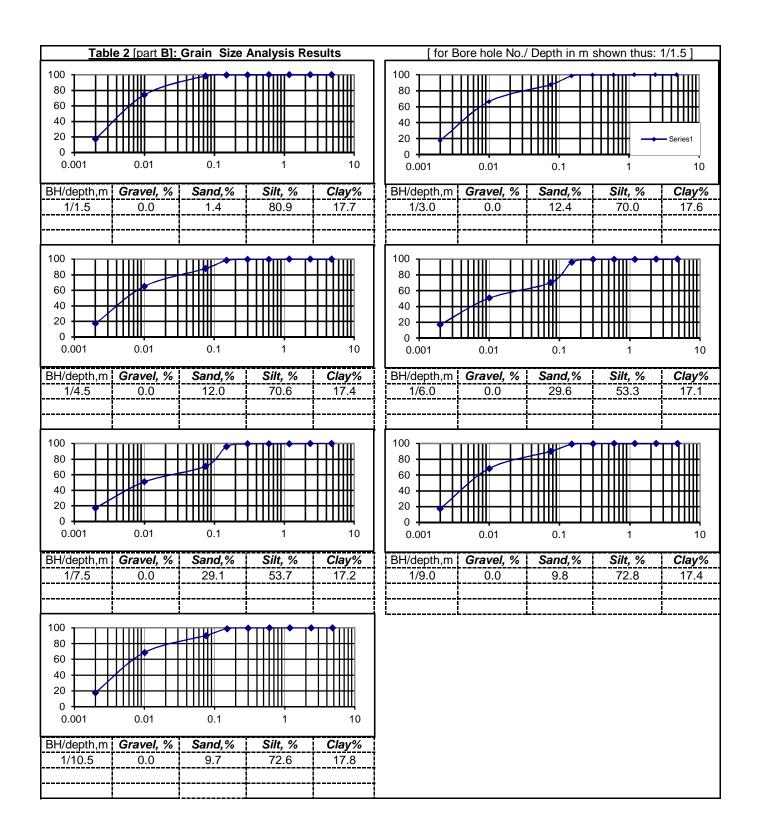
Appendix - A

NAME OF	WORK	: Sub soil Inve	estigation for C/O				BORING F	INISH DA	TE : 23.03	.2021		WATER T	ABLE	: 3.20 m bg	gl	
Islamia H	ligh Scho	ool-cum-Inte	er College at Olhanpur, Block - Marhaura, I	Dist. Sar	an		BORING N	METHOD :	Rotary							
BORE HO	LE NO. : 1		Site Incharge - Ashok Pandey				TERMINA	TION DEP	TH :10.5 r	n		RECORD	ON	: 23.03.2	021	
GL (m)		SPT 'N' Value	Visual Description of Soil with IS Classification	Dept	th(m)	(ix,%	(gm/cm3)	Natural Moisture Content (%)	ity		Shear Te		Compression Index (C _c)
Depth Below GL (m)	Sample No.	observation			1	Thickness (m)	Liquid Limit	Plastic Limit	Plasticity Indix,%	Bulk Density (gm/cm3)	tural Moist	Specific Gravity	Type of Test	Cohesion, c kg/cm2)	Friction Angle, f°	mpression
Del	Sar	Obsr.		from	to	Thi	Liq	Pla	Pla	Bul	Nat (%)	Spe	Typ	Col kg⁄	Fric f°	Ĉ
1.0			Greyish clayey silt, ML	0.0		1.5										
1.5	S1	8			1.5		31.4	27.2	4.2	1.94	28.7	2.66		0.07	15.3	
2.5				1.5												
3.0	S2	13								1.94	28.3	2.64		0.12	15.8	
4.0																
4.5	S3	15	Greyish sandy clayey silt, ML			6.0	28.8	22.5	6.3	1.94	28.2	2.64		0.13	16.0	
5.5						0.0										
6.0	S4	17								1.94	28.1	2.64		0.15	16.2	
7.0																
7.5	S5	18			7.5		38.8	27.7	11.1	1.94	28.1	2.64		0.16	16.3	
8.5				7.5												
9.0	S6	21	Greyish sandy clayey silt, MI			3.0				1.95	28.5	2.67		0.18	16.6	
10.0			Greyish sanuy dayey siit, IVI			5.0										
10.5	S7	23			10.5					1.95	28.4	2.67		0.21	16.8	

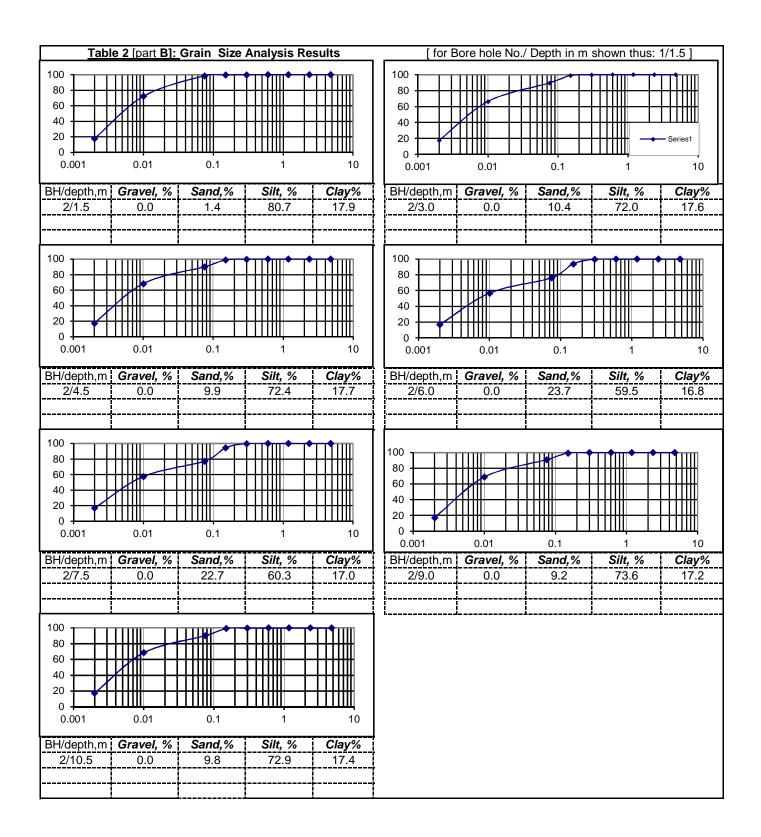
NAME OF	WORK	: Sub soil Inve	estigation for C/O				BORING F	INISH DA	TE : 23.03	.2021		WATER T	ABLE	: 3.30 m bg	gl	
Islamia H	ligh Scho	ool-cum-Inte	er College at Olhanpur, Block - Marhaura,	Dist. Sar	an		BORING N	METHOD :	Rotary							
BORE HO	LE NO. : 2		Site Incharge - Ashok Pandey				TERMINA	TION DEP	TH :10.5 r	n		RECORD	ON	: 23.03.2	2021	
Depth Below GL (m)	Ċ	SPT 'N' Value observation	Visual Description of Soil with IS Classification	Dept	th(m)	(u		t.	%, xibr	Bulk Density (gm/cm3)	Natural Moisture Content (%)	avity	, ti	Shear Te		Compression Index (C $_{\rm c}$)
pth Belo	Sample No.					Thickness (m)	Liquid Limit	Plastic Limit	Plasticity Indix,%	k Densit	tural Mo	Specific Gravity	Type of Test	Cohesion, kg/cm2)	Friction Angle, f°	mpressi
Del	Sar	Obsr.		from	to	Thi	Liq	Pla	Pla	Bul	Nat (%)	Spe	Typ	kg′ Col	Fric f°	Ö
1.0			Greyish clayey silt, ML	0.0		1.5										
1.5	S1	10			1.5					1.94	28.5	2.65		0.09	15.5	
2.5				1.5												
3.0	S2	14					31.4	26.6	4.8	1.94	28.2	2.64		0.13	15.9	
4.0																
4.5	S3	15	Overviek eendy elevey eik MI			6.0				1.94	28.2	2.64		0.13	16.0	
5.5			Greyish sandy clayey silt, Ml			6.0										
6.0	S4	16					35.7	28.8	6.9	1.94	28.2	2.64		0.14	16.1	
7.0																
7.5	S5	17			7.5					1.94	28.1	2.64		0.15	16.2	
8.5				7.5												
9.0	S6	21	Yellowish sandy clayey silt, MI			3.0	35.9	29.4	6.5	1.95	28.5	2.67		0.18	16.6	
10.0			renowish sandy dayey siit, Mi			3.0										
10.5	S7	24			10.5											

NAME OF	WORK	: Sub soil Inve	stigation for C/O				BORING F	INISH DA	TE : 24.03	.2021		WATER T	ABLE	: 3.20 m bg	gl	
Islamia H	ligh Scho	ool-cum-Inte	r College at Olhanpur, Block - Marhaura, I	Dist. Sar	an		BORING N	METHOD :	Rotary							
BORE HO	DLE NO. : 3		Site Incharge - Ashok Pandey				TERMINA	TION DEP	TH :10.5 r	n		RECORD	ON	: 24.03.2	021	
L (m)		SPT 'N' Value		Dept	th(m)				%'	m/cm3)	e Content			Shear Te	-	ndex (C _c)
Depth Below GL (m)	Sample No.	observation	Visual Description of Soil with IS Classification		-	Thickness (m)	Liquid Limit	Plastic Limit	Plasticity Indix,%	Bulk Density (gm/cm3)	Natural Moisture Content (%)	Specific Gravity	Type of Test	Cohesion, c (kg/cm2)	Friction Angle, f ^o	Compression Index (C $_{\rm c}$)
Dep	Sar	Obsr.		from	to	Thic	Liqu	Plas	Pla	Bull	Nat (%)	Spe	Тур	Cot kg/c	Fric f°	Cor
1.0			Greyish clayey silt, MI	0.0		1.5										
1.5	S1	10	Croylon ordycy on, wi		1.5		37.5	29.6	7.9	1.94	28.5	2.65		0.09	15.5	
2.5				1.5												
3.0	S2	13	Greyish sandy clayey silt, ML			3.0				1.94	28.3	2.64		0.12	15.8	
4.0						3.0										
4.5	S3	14					33.5	27.8	5.7	1.94	28.2	2.64		0.13	15.9	
5.5																
6.0	S4	16	Greyish clayey silt, ML			3.0				1.94	28.2	2.64		0.14	16.1	
7.0						0.0										
7.5	S5	20			7.5					1.95	28.5	2.67		0.17	16.5	
8.5				7.5												
9.0	S6	20	Blakish silty clay, Cl			3.0				1.95	28.5	2.67		0.17	16.5	
10.0			Diarish sity diay, Or			0.0										
10.5	S7	27			10.5		41.5	24.8	16.7							

Report on sub-soil investigation for the proposed Islamia High School-cum-Inter College at Olhanpur, Block - Marhaura, Dist. Saran

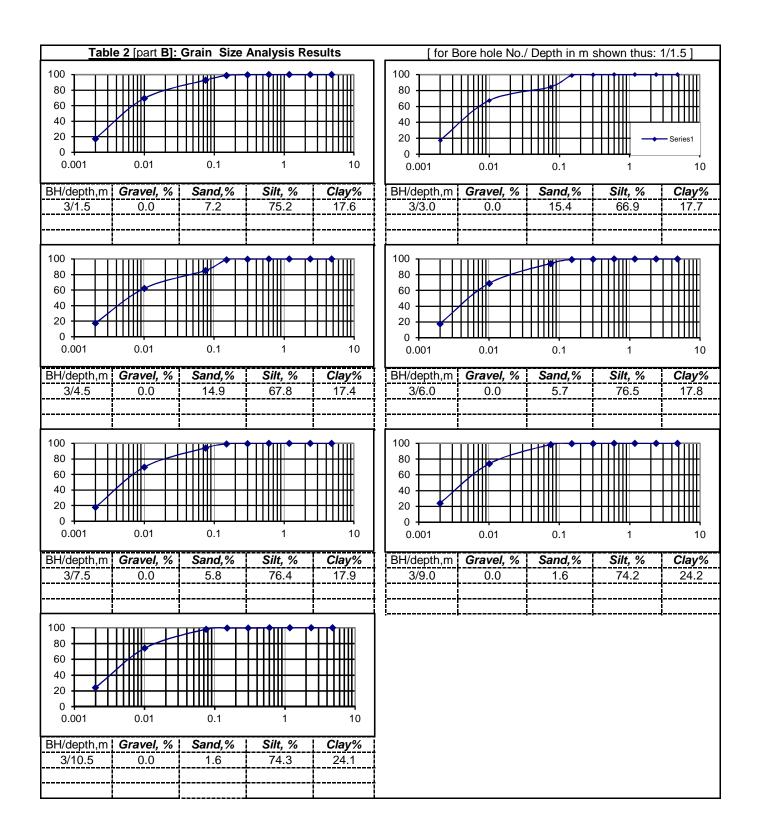


Report on sub-soil investigation for the proposed Islamia High School-cum-Inter College at Olhanpur, Block - Marhaura, Dist. Saran

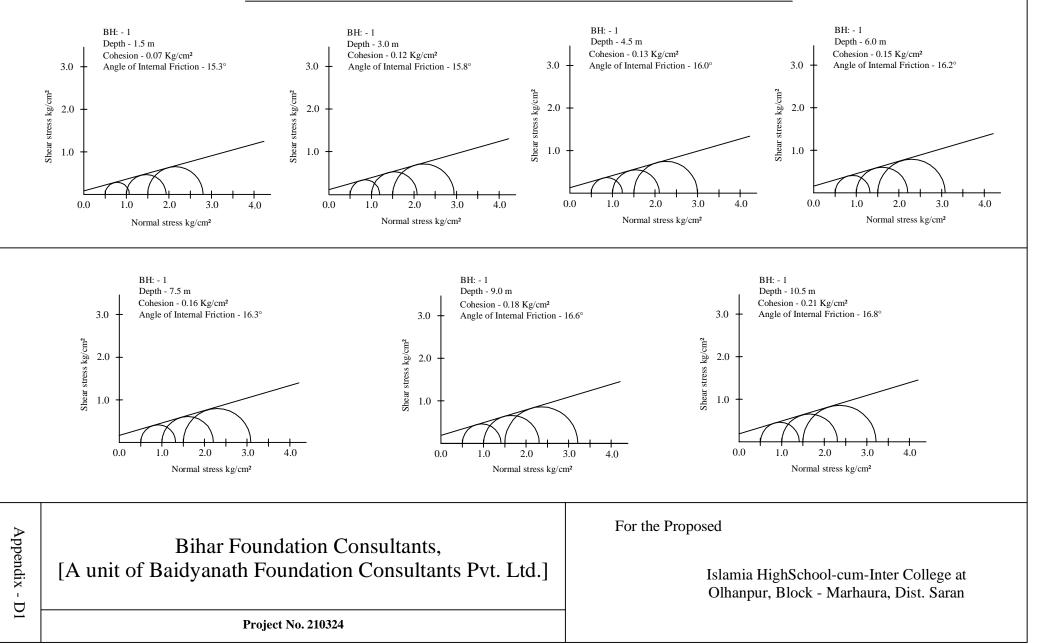


Bihar Foundation Consultants 403, Ganga Darshan Apartment, Patna-10 [A Unit : Baidyanath Foundation Consultants Pvt. Ltd.,]

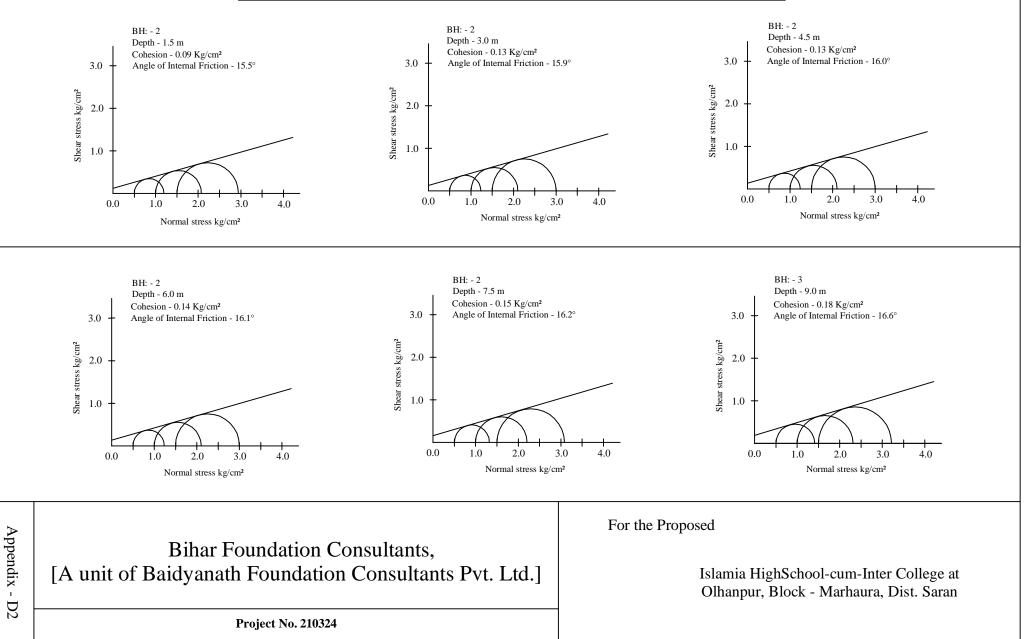
Report on sub-soil investigation for the proposed Islamia High School-cum-Inter College at Olhanpur, Block - Marhaura, Dist. Saran



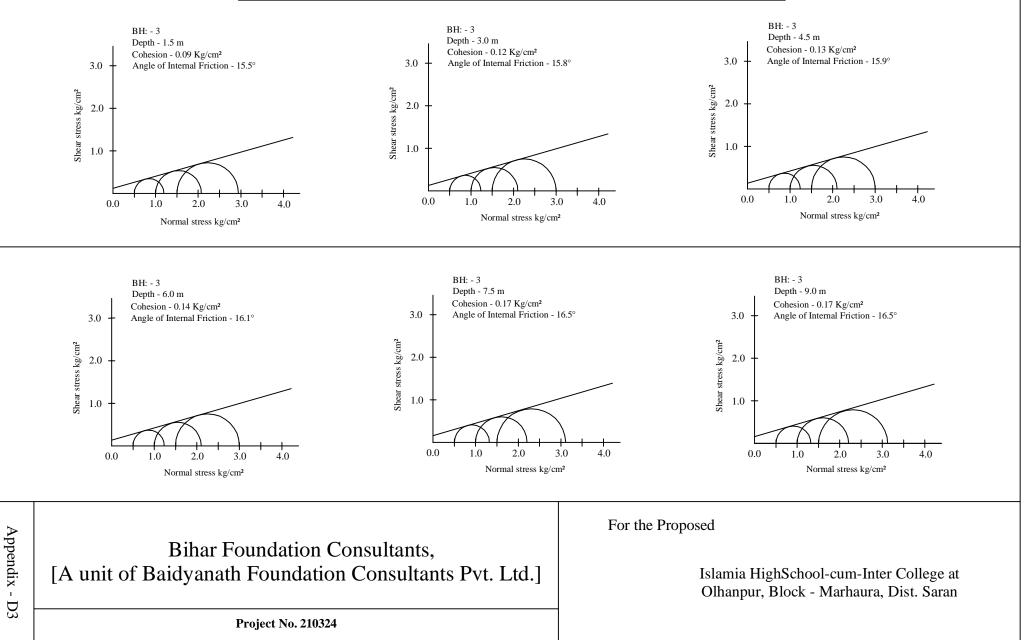
TRIAXIAL / DIRECT SHEAR TEST PLOTS



TRIAXIAL / DIRECT SHEAR TEST PLOTS



TRIAXIAL / DIRECT SHEAR TEST PLOTS



Report on Sub Soil Investigation for the proposed Islamia High School-cum-Inter College at Olhanpur, Block - Marhaura, Dist. Saran SAMPLE CALCULATION OF BEARING CAPACITY OF SHALLOW FOUNDATION

The determination of the **net safe bearing capacity**, \mathbf{q}_{ns} , is done first on the basis of the shear failure criterion after dividing the value of the **net ultimate bearing capacity** \mathbf{q}_{nf} , calculated as described below, by a suitable factor of safety. The **net soil pressure**, \mathbf{q}_s , for a given permissible settlement is then calculated as explained in the next section. The lower of the two values, \mathbf{q}_{ns} and \mathbf{q}_s , thus determined is taken as the **allowable bearing capacity** of the soil.

1. <u>Shear Failure Criterion</u>. The net ultimate bearing capacity q_{nf} (t/m²) of a shallow foundation of breadth B (m) and depth D (m) is given as per IS:6403-1981 (Sec.5.1.2) by the following equation :

 $q_{nf} \ = \ c \ N_c \ \ s_c \ \ d_c \ \ I_c \ \ + \ \ q \ (N_q \ \ - 1) \ s_q \ \ d_q \ \ \ I_q \ \ + \ \ 0.5 \ \gamma \ B \ N_\gamma \ \ s_\gamma \ \ d_\gamma \ \ I_\gamma \ w$

where $c = cohesion (t/m^2)$

 $q = effective surcharge (t/m^2)$

 γ = unit weight of subsoil (t/m³)

 N_c , N_γ , N_q = bearing capacity factors, which are functions of ϕ , the angle of internal friction of the soil

 $s_c , s_q , s_\gamma = shape factors$

 $d_c, d_q, d_\gamma = depth factors$ $I_c, I_q, I_\gamma = inclination factors$ related to cohesion, surcharge and density of subsoil respectively

w = water table factor (= 0.5 to 1.0) depending on the depth, D_w of water table-vide Table below.

The bearing capacity factors (N's) are functions of ϕ , the angle of internal friction of the soil. Their values are found for general shear failure by referring to standard tables. If subsoil conditions are such as to lead to local shear failure, the values of these factors are found for a reduced value of angle of internal friction (ϕ ') given by the equation : tan ϕ ' = 0.67 tan ϕ . The value of cohesion is also reduced to c' = 0.67 c.

The values of the other fa	actors for usua	l conditions are as	tabulated below :

Sc =	1.3 1+0.2B/L 1	$d_c = 1+0.2 (Nf)^{0.5} D/B$	D _w at	G.L.	Fou'dn.Level
s _q =	1.2 1+0.2B/L 1	$d_q = d_{\gamma} = 1$ for $f < 10^{\circ}$	w =	0.5	1
s _g =	0.8//0.6 1-0.4B/L 1	$d_q = d_{\gamma} = 1 + 0.1 (Nf)^{0.5} D/B$ f > 10°	Inte	erpolation	between
FOR	sq.// O Rect. STRIP	$I_{\rm c}$, $I_{q}, I_{\gamma}=1$ for vertical load	the	se values	is linear.

In the present case, the representative values of cohesion \mathbb{O} and angle of internal friction (ϕ)of the soil may be obtained from the soil data given earlier.

One example of calculation for a certain depth and width of a strip or square footing is given in the **Table A** on the next page. Full submergence of the soil has been assumed. The **safe bearing capacity**, q_{ns} has been obtained by dividing q_{nf} by a **safety factor**, **3**. The net safe bearing capacity for a footing of the selected size and depth of footing is to be seen in its last column. Calculations of safe bearing capacities for other depths and widths of footings are done similarly.

2 Calculation of allowable bearing capacity based on settlement criterion

The **net soil pressure**, \mathbf{q}_s (t/m²) for a permissible settlement of 25 mm is give by Teng's formula:

$$\mathbf{q}_{s} = 3.5 [N'' - 3] \left[(B + 0.3)/2 B \right]^{2} w' F_{d} t/m^{2}$$

where

N'' = corrected value of N from SPT

 $F_d = [1 + D/B] < or = 2$

D, B and w' are as defined before.

Report on Sub Soil Investigation for the proposed Islamia High School-cum-Inter College at Olhanpur, Block - Marhaura, Dist. Saran For a permissible settlement of **S** mm, the allowable bearing capacity

 $\mathbf{q's} = \mathbf{S} \mathbf{q}_{\mathbf{s}} / 25$

The corrected SPT N" values used in the calculations based on the above formula for different depths below G.L. may be found from the recorded data.

The N' value used in any case is to be for the influence zone below the footing, which depends on its width. A sample of calculation of the allowable soil pressure for the chosen size and depth of footing and for the permissible settlement is given in **Table B** in the next section.

The net allowable bearing pressure will be the lower of the values of bearing pressures found in the two Tables A and B.

Table A

Shape	e of		F.S.=	γ, t∕r	n³=	C =	φ =	Nc =	Ng =	$N_{\gamma} =$
Found	lation:	STRIP	3		1.94	0.75	15.3	11.17	4.06	2.77
			dq =				I			
D [m]	B [m]	dc	dg	с	q	Term	Term	Term	qnf	qnf /F
1.5	2	1.20	1.098	0.75	1.455	10.02	4.88	2.94	17.85	5.95

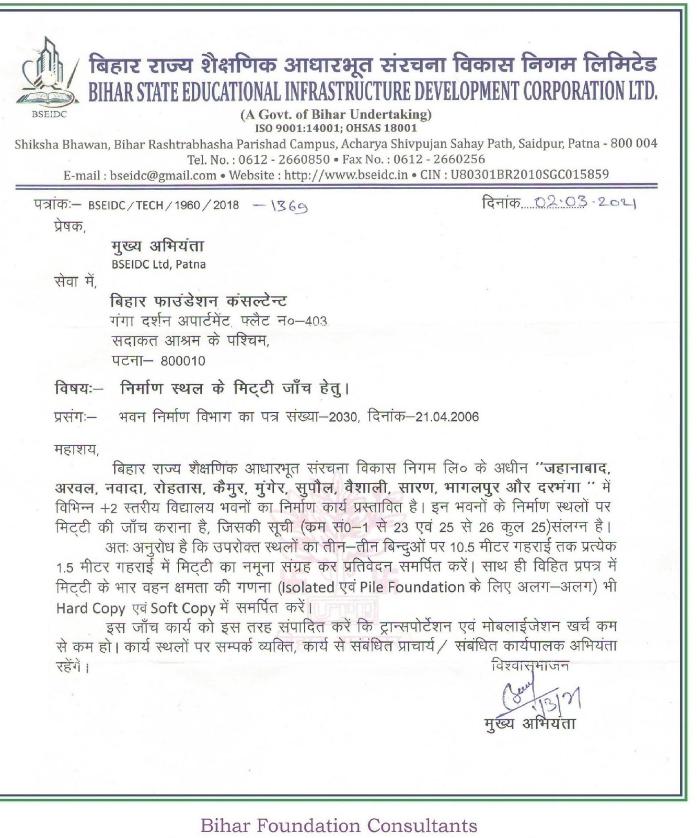
Calculation of Net Safe Bearing Pressure [based on shear failure criterion]

Table B

Calculation of Net Allowable Bearing Pressure [based on settlement criterion]

D	В	Fd =	N"	w'	q s =25	S	q s = 5		The ac	ljoining Tab ents	le ar	nd the	
m	m				t/m ²	mm	t/m²		helow	it are for a	footi	na of de	enth D
1.5	2.0	1.75	7	0.5	4.0502	50	8.1003			n, and wid			
The v	alue of al	llowable	bearing	, pressu	ure from t	he abov	e Table f	or s =	50	mm is =		8.1	t/m ²
The v	alue of	safe be	earing c	apacity	/ from sh	near cri	terion as	found	from T	able A	=	6.0	t/m ²
Hence	the allow	able bea	aring pre	essure fo	or settlem	ent, s= c	or <	50	mm	will be	=	6.0	t/m²

The calculations for other depths and widths of footing are similar.



403, Ganga Darshan Apartment, Patna-10 [A Unit : Baidyanath Foundation Consultants Pvt. Ltd.]

PN - 210324

Appendix - G1

	Biha	ar State Educatio	onal Infrastrucure Develop	÷ 1	Ltd.							
	1		List of Schools for Soil Test	· · · · · · · · · · · · · · · · · · ·								
Sl.No.	District	Block	Name of Vidyalay	Letter no. & Date of A/A	Name & Mobile no of Executive Engineer							
1	Jehanabad	Ratni Faridpur	High School, Rakasiya Dyaichak	11/भवन ०८-	Sri Binod Ranjan, 9661863636							
2	Arwal	Kurtha	Govt. High School, Kurtha	02/2018-176 dt. 26.02.2020	Sri Binod Ranjan, 9661863636							
3	Nawada	Hisua	High School, Pacharha		Sri Binod Ranjan, 9661863636							
4	Rohtas	Chenari	Gangotri Project High School, Chenari	11/वि11-48/2018 - 207 dt. 18.03.2020	Sri Ranvijay Kumar Sinha, 9934961293							
5	Kaimur	Durgawati	High School, Dhanechha	11/위ਕਜ 08-01/2017- 217 dt. 20.03.2020	Sri Rənvijay Kumar Sinha, 9934961293							
6	Kaimur	Durgawati	Shatruharan High School, Kalyanpur		-	-	-					Sri Ranvijay Kumar Sinha, 9934961293
7	Kaimur	Ramgarh	High School, Ramgarh		Sri Ranvijay Kumar Sinha, 9934961293							
8	Kaimur	Ramgarh	High School Rajendranagar, Deohaliya		Sri Ranvijay Kumar Sinha, 9934961293							
9	Kaimur	Nuaon	Ramayan singh High School, Banka Bahuaara		Sri Ranvijay Kumar Sinha, 9934961293							
10	Kaimur	Nuaon	Sarvodya High School, Guriyan		Sri Ranvijay Kumar Sinha, 9934961293							
11	Supaul	Chhatapur	Govt. Lalit Narayan Vidya Mandir, Balua Bazar		Sri Satish Prasad, 9523226037							
12	Munger	Dharhara	Bapu Peaveshika High School, Sundarpur	``	Sri Surendra Kumar, 7903912972							
13	Munger	Khargpur	Gandhi Memorial High School, Muzaffarganj	11/वि11-05/2019 - 219 dt. 20.03.2020 and 11/वि11-	Sri Surendra Kumar, 7903912972							
14	Munger	Khargpur	Inter High School, Lohachi	05/2019 -118 dt. 18.02.2021	Sri Surendra Kumar, 7903912972							
15	Munger	Jamalpur	Sardar Patel High School, Hanspuri		Sri Surendra Kumar, 7903912972							

Bihar Foundation Consultants 403, Ganga Darshan Apartment, Patna-10

[A Unit : Baidyanath Foundation Consultants Pvt. Ltd.]

PN -210324

Appendix - G2

il.No.	District	Block	Name of Vidyalay	Letter no. & Date of A/A	Name & Mobile no of Executive Engineer
16	Vaishali	Jandaha	Raghunandan Singh Ishwariy High School, Narharpur Mukunpur		Sri Rajeev Ranjan, 9234271071
17	Valshali	Jandaha	High School, Panapur Bateshwarnath	44/97777 00	Sri Rajeev Ranjan, 9234271071
18	Vaishali	Mahnar	High School, Basudevpur Chandel	11/भवन 08- 01/2019-49 dt. 15.09.2020	Sri Rajeev Ranjan, 9234271071
19	Vaishali	Mahnar	High School, Balak		Sri Rajeev Ranjan, 9234271071 V
20	Vaishali	Mahnar	High School, Gorigama		Sri Rajeev Ranjan, 9234271071
21	Saran	Marhaura	Islamia High School - cum - Inter College, Olhanpur	11/विविध 11- 05/2019-50 dt. 15.09.2020	Sri Anil Kumar, 9543014772
22	Jehanabad	Ghoshi	High School, Bairamsarai	11/भवन 08-01/2018 ऑश-क - 53 dt. 21.09.2020	Sri Binod Ranjan, 9661863636
23	Bhagalpur	Narayanpur	L.N.M. +2 Balika High School, Bhramarpur	11/भवन 08-01/2020 - 56 dt. 23.09.2020	Sri Sanjeev Kumar, 9122680145
24	Patna	Phulwari Sharif	Upgraded Uchch Maadhyamik vidyalay, Gannipur, Sakraicha	11/यो 11-01/2019- 55 dt. 22.09.2020	Sri Sunil Kr. Sinha, 8544126916
25	Darbhanga	Hanuman Nagar	(+2) Devnarayan High School, Panchobh	11/भवन 08-01/2018-57 dt. 23.09.2020	Sri Anil Kr. Singh, 9801494702
26	Darbhanga	Darbhanga	(+2) Onkar High School, Supaul Bazar	11/वि11-01/2020 - 86 dt. 09.12.2020	Sri Anil Kr. Singh, 9801494702
)	shailend	175 · 1274	Altray	Atten	03.2011
	Junior Engir	eer	Assistant Engineer	Executi	ve Engineer

Bihar Foundation Consultants 403, Ganga Darshan Apartment, Patna-10 [A Unit : Baidyanath Foundation Consultants Pvt. Ltd.]

PN -210324

Appendix - G3